



#### INDICATE

#### International Network for a Digital Cultural Heritage e-Infrastructure



# Cases from Italy: Novel approach to 3D archeology, 3D semantics, open sources and open standards, experiences of geoparsing Culturaltalia

Matteo Lorenzini

Ministry of Cultural Heritage and Activities, Italy

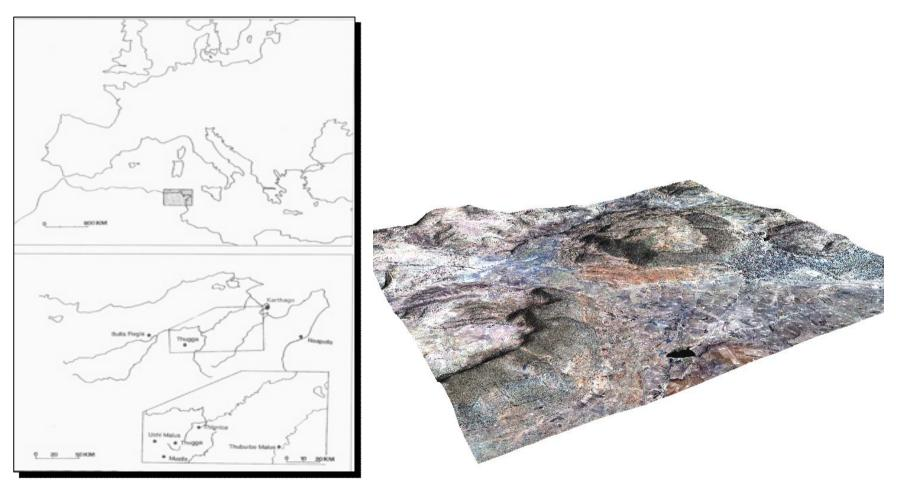
International workshop: Geocoded cultural content Ljubljana, 7<sup>th</sup> February 2012



- Uchi Maius: best practices for 3D GIS archeological Solution
- Culturaltalia project: use case for managing georeferenced digital resources

# **INDICAT** Geographical background of site

Uchi Maius is located about 100 Km south of Tunis in a hilly region; the site is in the lowland of Mejerda in the area called Hencir ed Douamis on the left bank of the Oued Arkou river.





The site was founded by numidian people in the V sec. b. C.

103 b.C after the Bellum lugurtinum the veterans of Mario were installed in this aera

179 d.C Uchi Maius was named as "res publica Uchitanorum Maiorum"; in a ephigraph

197 d.C were maked a statue of Settimio Severo in phorum area.

207 d.C Settimio Severo founding the restored of the phorum.

230 a.C under the principate of Severo Alessandro, Uchi obtained the autonomy and the title of Roman Colony

411 d.C were cited in a ephiscopal conference the Vescovo of Uchi Maius Octavianus.

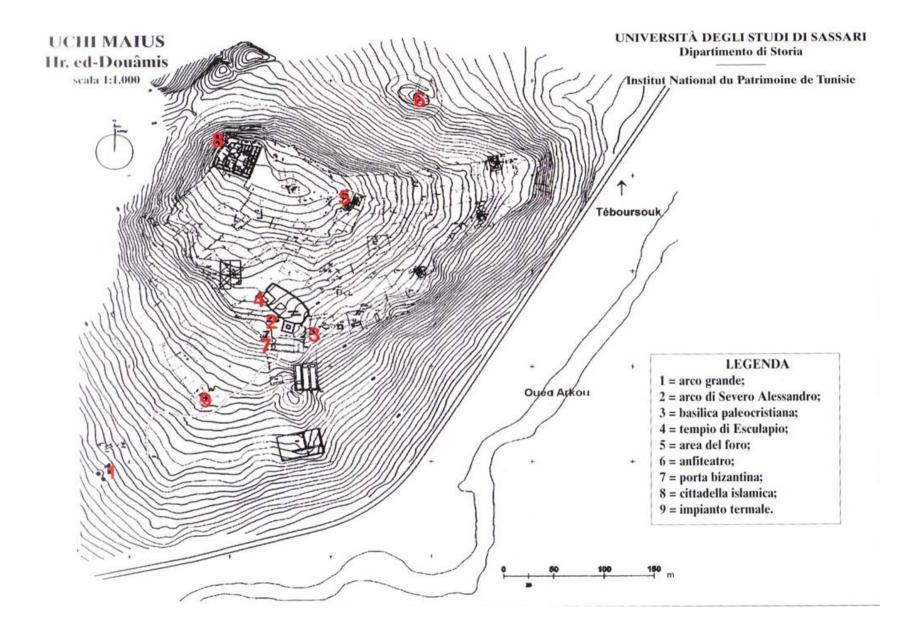
429 a.C vandal's conquist of Africa

V sec a.C the city was still fluorishing. In this period there were many manufacture installations created by reuse of roman objects. 646 d.C were remember the Tripolius.

27 settembre 1882 the city was discovered by the French captain Valentin

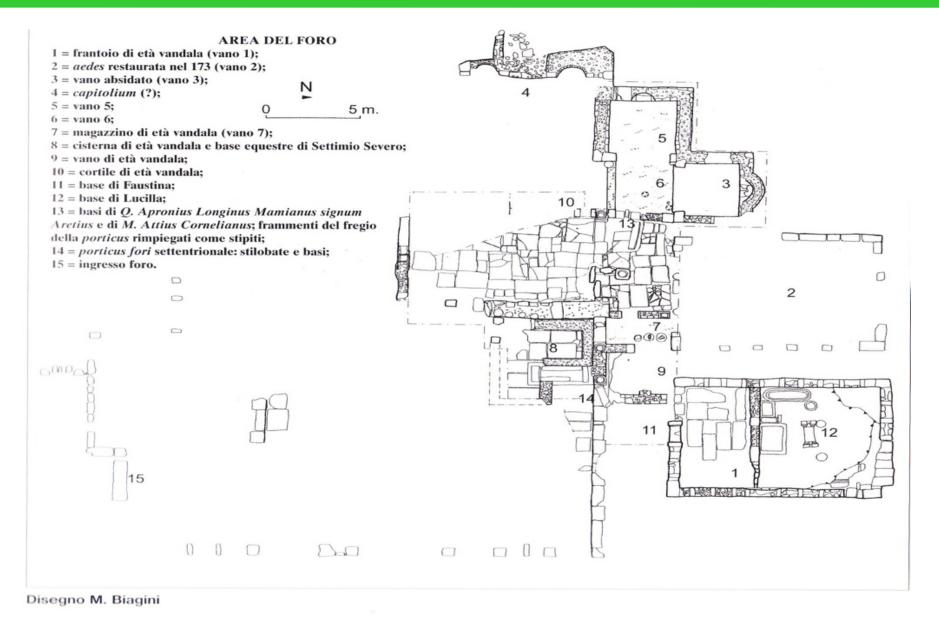
# **Archeological investigation**







### Forum area





The archaeological process is an unrepeatable operation documenting in an analytical way the excavation. For this reason we need:

SU (Stratigraphical Units Layers/Forms) Photos Maps, topographical plans, etc. GIS platform

To share data in a scientific community, the solution adopted so far is represented by the development of standardized data-models.

But it is not enough !





The best mode to share archaeological data is encoding them through a semantic approach. And for 3D data?

✓ Normally, 3D models are encoded using proprietary format like dwg, 3d shape or 3ds, etc.

✓ Models developed by means of proprietary format aren't interoperable.

 $\checkmark$  Although they are standard de facto it is impossible in general to use them to share the data



# Possible solution to the problem is the using of format XML oriented, but it is useful to make a distintion to different XML

	X3D	U3D	KML	COLLADA	IFC	CityGML
geometry	+	+	0	+	++	+
georeferencing	+		+		(IFG) +	++
appearance	+	+	0	++	0	+
topology	0	0		0	+	+
semantics	0			0/+	++	++
linking / embedding	+		++	++		++

Legend: 0 = basic, + = sophisticated, ++ = comprehensive; empty = not supported





- Suitable for spatial data infrastructure
- Mappable on appropriate exchange format GML3
- Linkable to any CityGML feature more specialized, functional models or external data sources

It can express four levels to encode the details (LOD)

- It is a subset of GML3 geometries:
  - Boundaries representation in absolute coordinates
  - It is directly manageable within 3DGIS / Geo DB

Unfortunately is developed for defining just modern feature





# **Different LOD of details**



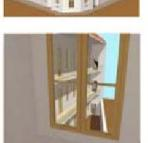
LOD 0 – Regional model



LOD 3 – Detailed architectural model



LOD 1 – City model



LOD 4 – Interior Model



LOD 2 – City model with explicit roof structure



Our proposal consist of using of an integrated system composed by:

**blender** Blender software to develop the 3D model from the raw data of the total station

✓ Protegè software for the development of the archaeological ontology based on CityGML schema

Grass GIS in order to

→ Geo referenced the model in DTM scene

→Convert the dataset in GML format

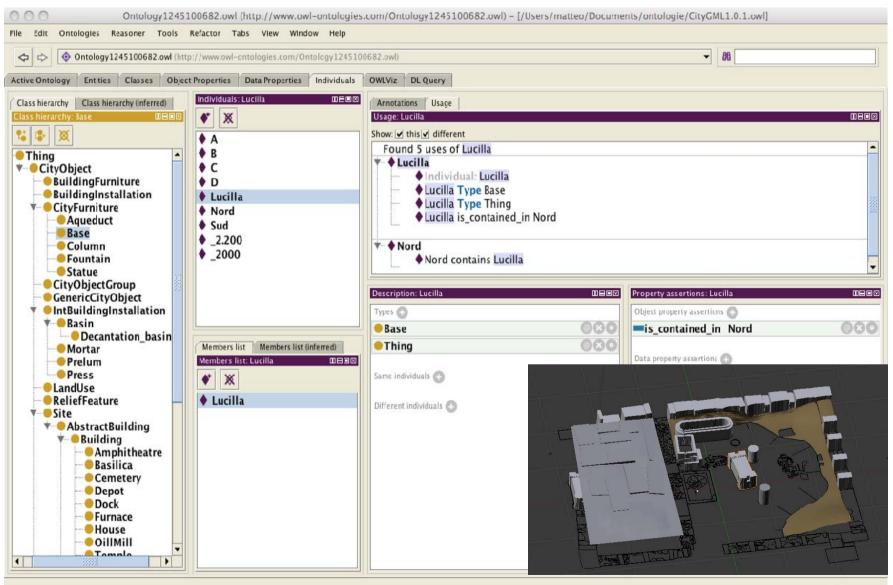
# INDICAT

# **3D model**

Blender [/Users/matteo/Desktop/Foro/sa	ve.blendi
👔 : 🗵 File Add Timeline Game Rander Help 💠 SR:2-Modal 🛛 🗶 🗈 SCE:biagini2 🗙 📀 www.bler	cer org 249.2 Fa:11-1057   Mem:55.67M (0.33M) Base
	🔍 🖉 biagini2
	RenderLayers   🔯
	🔻 🐮 Base 💿 A 🖬
	V 🕰 Is_utilize_like Prael
the standard	Q L-GSLAYER
	🕨 🕨 😓 🐨 🖓 🕼
	🕨 🕻 Basin_B   🛆 🛛 👁 🕼
	🕨 🐛 Camera I 🗇 🗸 🗸 🖓
	🕨 🕨 🗘 🖉 👁 😓 🕅
	🖉 🕨 🔁 🖉 🖉
	► 🕊 Lamp   🔆 🗸 🗸
	► 🕊 Lamp. D01   🔆
	P K Mesh I △ @ b (
	🔹 🔍 🖉 🖉 🖉
	▼ <u>A</u> is_utilize_like A
	OL-GSLAYER
	► 🕻 US   Δ. 🔹 👁 🗛 (
	🕨 🔁 Wall   🛆 🔷 🕸 🖗
	🕨 🕻 II_GSLAYER   🛆 🔍 🖗 🕼
	► 🗶 pl_GSLAVER   🛆 🥥 🔹 🗞 (
	► 🗶 pl_GSLAVER.001   🖉 🕥 🖝 🗞
	► 🗶 pl_GSLAVER.002   🛆 🔘 👁 🗛
	► 🕊 pl GSLAYER.003   🖉 🕥 🔹 🗛
	► 🗶 pl_GSLAYER.004   Δ 🔾 👁 🗛 (
	► 🕻 pl_GSLAYER.005   🛆 🕥 🔹 🗞 (
U (1) Base	► 之 pl_GSLAYER.006   △ ④
🗯 🔻 View Select Mesh 🛕 Edit Mode ≑ 🍎 🛊 👧 🖙 🖑 🛆 💿 🛚 Global ≑ 🎯 🗄 🔗 😓 🖉 🖉	I III View Search All Scenes ≑
Inikand Naterialo     Mesh Toolo     Mutires	UV Calculation V Modifiers Shapes Viesh Tools More
s s_utilize_lke Prael F OB Base Auto Smooth TexMesh: Eeauty/Short Subdivide Innervert + Add	Multires Add Modifier To: Base Seect Swap Hide Pevea
Vertex Groups E L-CSLAVER Sticky Make Noise Hash Xsort Fractal	NSize: 0.001 Ecge Length Draw Normals Edge Angles
Vertex Groups L CSLAYER Retopo UV Texture New Rem Dou Limit: 0.001 hreshold: 3.010	Draw Normals Draw VNormals Face Area
New Delete New Delete Control Control Control Control Control	Dray Faces Loop Select
Assign Remove Select Deselect Center Leaver Spin Spin Dup Screw	Draw Edgeo Draw Creases
Select Decel. Assign Double Sided Keer Orriginal Cockvise	Draw Bevel Weight All Edges Draw Seams X-axis mirro
AutoTsxSpace Set Smoo Cet Solid No V.Normal Flip Extrude Dup - Offset: 1.00	Draw Sharp



# ontology




No Reasoner set



# **3D object and DTM integration**



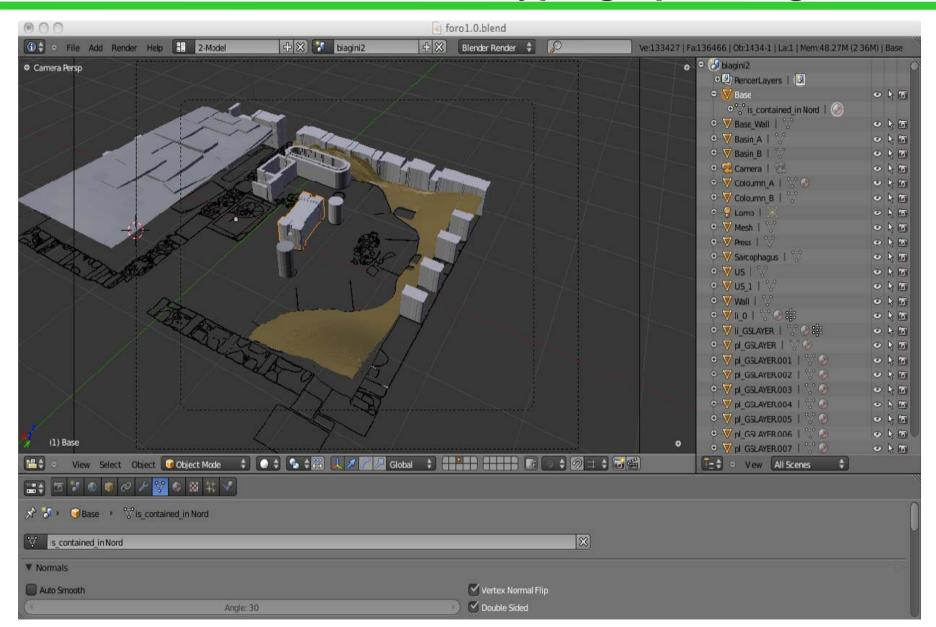


# <owl:Thing rdf:about=""> <rdf:type rdf:resource="<u>http://www.ow</u>

ontologies.com/Ontology1245100682.owl#Base"/ <rdf:type <is\_contained\_in rdf:resource="http://www.owlontologies.com/Ontology1245100682.owl#Nord"/> </owl:Thing>



# INDICAE 3d view and hypergraph navigation





The use of Open Format is a good solution for data sharing
 CityGML and OWL represent a good integration for the management of 3D data

- > This is a good standardization according to standard ISO
- > The implemented ontology allows the reuse of data
- > Open Source solution

### **Disadvantages**

The visualization of semantical relations is able to just by Blender with hypergraph

### Next steps

Integrating CityGML.owl with SKOS thesauri (ex. Ghetty thesaurus)
 Developing a GUI for WEB GIS in order to view the semantical model in DTM as web application



# Culturaltalia project

Culturaltalia promotes an integrated access to the italian cultural resources.

#### Contents

#### Metadata Index

More than 2 million of records from the providers data sources (except bibliographic records)

Editorial articles News and articles from the editorial staff

Web sites selection More than 5.000 web sites selected

Multimedia More than 100 Videos



More different from Uchi Maius:

- Concerning just 2D data
- Interaction between application profile (PICO) and OAI-PMH repository
- Social platform (actually in definition)



The PICO Thesaurus is a hierarchical controlled list of terms for the classification of the resources in the Italian Culture Portal.

Its purposes:

- Describing topics of resources both from external data sources and from editorial board
- Classifying resources, codified with the PICO AP, within the Index of metadata.



## **Pico thesaurus**

The PICO Thesaurus is a controlled list of hierarchical terms, aimed to describe the topic of the resource and to classify the metadata whithin the Index.

It has been designed to manage an aggregation of resources from cross domain providers.

It is an encoding scheme of PICO AP to refine the simple element dc:subject:

<dc:subject xml:lang="en" xsi:type="pico:Thesaurus"> http://culturaitalia.it/pico/thesaurus/4.0#photographs</ dc:subject>

It is published on a persistent URL: <a href="http://purl.org/pico/thesaurus\_4.1.0.skos.xml">http://purl.org/pico/thesaurus\_4.1.0.skos.xml</a>

PICO Thesaurus (available in Italian and English)

Who – The cultural life protagonists:

- Persons
- Families
- Public and private bodies

What – Cultural heritage, documentary resources, services, domain areas, activities for the development and the preservation of cultural heritage:

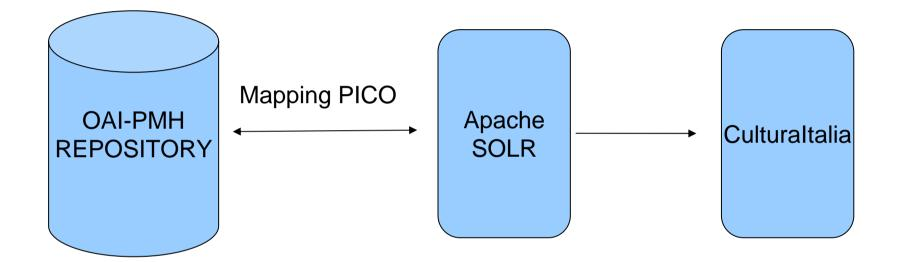
- Cultural repositories
- Cross domain artworks
- Applied art
- Scientific research and education
- Events, services, law

Where – Locations

When - Cronology



**Data processing** 



<dcterms:spatial xsi:type="pico:PostalAddress"> PlaceName=zona Venezia Nuova ; city=Livorno ; province=LI </dcterms:spatial>



# Use case I

		Filtri applicati:		
cultura		<ul> <li>[x] Ambito geografico = Ita</li> </ul>		
Cultura Italia un patrimonio Italia da esplorare		🗢 [x] - Toscana		
		[x] Livorno		
Home Percorsi Fo	ocus Eventi News Foto Video Link			
Ricerca per: fortezza vecchia	C SBN			
Intezza veceni	ArtPast - catalogo opere			
sei in: Ricerca - Risultato	d'arte (700)			
		<ul> <li>Touring Club Italiano (70)</li> <li>ICCU Anagrafe delle</li> </ul>		
Esplora	Risultato della ricerca			
≡ Consulta l´indice				
🔿 Archeologia	Ricerca nell'indice	Categoria		
Architettura	Sono presenti 17 risultati nellindice.	-		
🔘 Arti visive	🔹 Ricerca negli articoli	<ul> <li>Beni culturali (700)</li> <li>Enti (48)</li> </ul>		
🔘 Ambiente e paesaggio	Sono presenti 1 risultati negli articoli.	Lind (10)		
🗿 Cinema e media	<ul> <li>Ricerca nel catalogo SBN Sono presenti 17.724 risultati nel catalogo SBN.</li> </ul>	Tipo		
🗇 Musica				
💿 Spettacolo		<ul> <li>Oggetto fisico (700)</li> <li>Orgetto fisico (70)</li> </ul>		
Tradizioni popolari		<ul> <li>Oggetto fisico (70)</li> </ul>		
🖸 Letteratura				
Scienze umane		Ambito geografico		
🕒 Cultura Scientifica		<ul> <li>Livorno (556)</li> </ul>		
Formazione, ricerca e sviluppo		<ul> <li>Portoferraio (209)</li> </ul>		
sviiuppo		<ul> <li>Piombino (11)</li> </ul>		
		<ul> <li>Campiglia Marittima (7)</li> </ul>		
		» Altri 14 elementi		

# Use case II





#### Veduta della vecchia darsena e della fortezza vecchia

Tipo: Immagine fissa Categoria: Beni architettonici Copertura: Non applicabile Ambito geografico: \*\*\*\*\*\*\*\*\*\*, Livorno, Italia

#### Immagini di anteprima

Veduta della vecchia darsena e della fortezza vecchia

#### Fonte dati

Archivio Scala Group / Nome del set di immagini rese disponibili su Cl Identificatore: 0075355

🖾 xml 🌶 consulta la scheda esterna

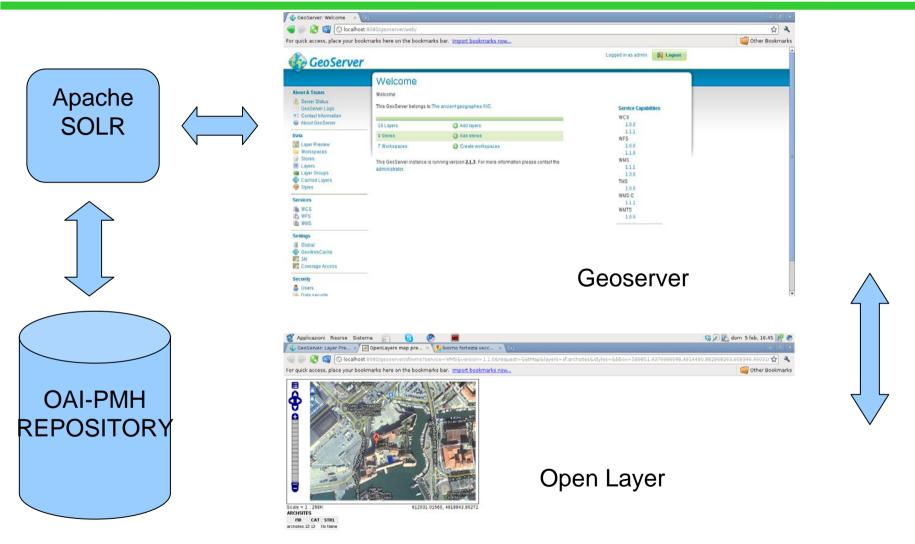


# **PICO XML resources**

v<pico:record xmlns:pico="http://purl.org/pico/1.0/" xmlns:dc="http://purl.org/dc/elements/1.1/" xmlns:dcterms="http://purl.org/dc/terms/"</pre> xmlns:xsi="http://www.w3.org/2001/XMLSchema-instance" xsi:schemaLocation="http://purl.org/pico/1.0/ http://purl.org/pico/1.0/ http://purl.org v<dc:description xml:lang="it"> Realizzata nel 1590-94 sui marazzi del porto pisano, voluta da Ferdinando I e disegnata da Bernardo Buontalenti, era originariamente unita alla Fortezza Vecchia; danneggiata nella seconda guerra mondiale, è oggi adibita a parco pubblico; alcuni locali sono stati trasformati in sale per conferenze e mostre. </dc:description> <dc:identifier>56263</dc:identifier> <dc:subject xsi:type="pico:Thesaurus"> http://culturaitalia.it/pico/thesaurus/4.0#mura fortificazioni </dc:subject> <dc:title xml:lang="it">Fortezza Nuova, Livorno</dc:title> <dc:type xsi:type="dcterms:DCMIType">Physical0bject</dc:type> ▼<dcterms:isReferencedBy xsi:type="dcterms:URI"> http://www.touringclub.com/monumento/toscana/livorno/fortezza-nuova.aspx </dcterms:isReferencedBv> <dcterms:spatial xsi:type="pico:PostalAddress"> PlaceName=zona Venezia Nuova ; city=Livorno ; province=LI </dcterms:spatial> </pico:record>



# **Culturaltalia GIS architecture**





# **Geoserve & OpenLayer: Why?**

- → Open Source sulution
- Guarantee the managin of format suggested by INSPIRE directive
- → Integration with WMS/WFS/OAI-PMH
- → Very good tyling system



- → Developing a social GIS platform
- Integration between PICO thesaurus and geographical ontology
- → Development of GIS mobile app for Culturaltalia project



# Thanks for the attention!

matteo.lorenzini@beniculturali.it